

India Meteorological Department (Ministry of Earth Sciences)

NATIONAL BULLETIN NO. 12 (BOB/10/2022)

TIME OF ISSUE: 1430 HOURS IST DATED: 24.12.2022

FROM: INDIA METEOROLOGICAL DEPARTMENT (FAX NO. 24643965/24699216/24623220)

TO: CONTROL ROOM, NDM, MINISTRY OF HOME AFFAIRS (FAX.NO. 23093750)

CONTROL ROOM NDMA (FAX.NO. 26701729)

CABINET SECRETARIAT (FAX.NO.23012284, 23018638)

PS TO HON'BLE MINISTER FOR S & T AND EARTH SCIENCES (FAX NO.23316745)

SECRETARY, MOES (FAX NO. 24629777)

H.Q. (INTEGRATED DEFENCE STAFF AND CDS) (FAX NO. 23005137/23005147)

DIRECTOR GENERAL, DOORDARSHAN (23385843)

DIRECTOR GENERAL, AIR (23421105, 23421219)

PIB MOES (FAX NO. 23389042)

UNI (FAX NO. 23355841)

D.G. NATIONAL DISASTER RESPONSE FORCE (NDRF) (FAX NO. 26105912, 2436 3260)

DIRECTOR, PUNCTUALITY, INDIAN RAILWAYS (FAX NO. 23388503)

CHIEF SECRETARY, TAMIL NADU (FAX NO 044-25672304)

CHIEF SECRETARY, ANDHRA PRADESH (FAX NO. 0863-2441029, 08645-246600)

CHIEF SECRETARY, PUDUCHERRY (FAX NO 0413-2334145)

ADMINISTRATOR, ANDAMAN & NICOBAR ISLANDS (FAX NO. 03192-232656)

CHIEF SECRETARY, KARNATAKA (FAX NO. 080-22258913)

CHIEF SECRETARY, KERALA (FAX NO. 0471-2327176)

ADMINISTRATOR, LAKSHADWEEP ISLANDS (FAX NO. 0413-262184)

Sub: Depression over Southwest Bay of Bengal

The Depression over Southwest Bay of Bengal moved west-southwestwards with a speed of 15 kmph during past 06 hours and lay centered at 1130 hours IST of today, the 24th December over the same region near latitude 10.5°N and longitude 83.7°E about 340 km northeast of Trincomalee (Sri Lanka), 420 km east of Nagappattinam (Tamil Nadu) and 470 km east-southeast of Chennai (Tamil Nadu).

It is likely to move further west-southwestwards and reach near Sri Lanka coast by 25th morning. Thereafter, it would continue to move west-southwestwards across Sri Lanka and reach Comorin Area and neighbourhood by 26th morning.

Warnings:

(i) Rainfall warning (Graphics enclosed)

- Light to moderate rainfall at many places with heavy rainfall at isolated places is likely over south coastal Tamil Nadu on 25th & 26th December 2022.
- Light to moderate rainfall at a few places with heavy rainfall at isolated places is likely over south Kerala on 26th December 2022.
- Light to moderate rainfall at many places with heavy rainfall at isolated places is likely over Lakshadweep Islands on 27th December 2022.

(ii) Wind warning (Graphics enclosed):

Southwest Bay of Bengal along & off Tamil Nadu and Sri Lanka coasts:

Squally wind speed reaching 45-55 kmph gusting to 65 kmph is likely to prevail till 25th December morning becoming 40-50 kmph gusting to 60 kmph till 26th morning and decrease thereafter.

Adjoining areas of southeast & westcentral Bay of Bengal:

Squally weather with wind speed reaching 40-50 kmph gusting to 60 kmph is likely to prevail on 24th December and decrease thereafter.

Gulf of Mannar and Comorin Area along & off south Tamil Nadu & west Sri Lanka coasts:

Squally weather with wind speed reaching 40-50 kmph gusting to 60 kmph is likely to prevail on 24th December becoming squally wind speed reaching 45-55 kmph gusting to 65 kmph during 25th and 26th December.

Lakshadweep Islands & adjoining Southeast Arabian Sea:

Squally weather with wind speed reaching 40-50 kmph gusting to 60 kmph is likely to prevail on 27th December.

Southeast Arabian Sea & adjoining Lakshadweep Islands:

Squally weather with wind speed reaching 40-50 kmph gusting to 60 kmph is likely to prevail on 28th December.

Sea condition:

Southwest Bay of Bengal along & off Tamil Nadu and Sri Lanka coasts:

Sea condition is likely to be rough to very rough till 26th December morning and improve thereafter.

Adjoining areas of southeast & westcentral Bay of Bengal:

Sea condition is likely to be rough on 24th December and improve thereafter.

Gulf of Mannar and Comorin Area along & off south Tamil Nadu & west Sri Lanka coasts:

Sea condition is likely to be rough to very rough during 25th and 26th December.

Lakshadweep Islands & adjoining Southeast Arabian Sea:

Sea condition is likely to be rough to very rough on 27th December.

Southeast Arabian Sea & adjoining Lakshadweep Islands:

Sea condition is likely to be rough on 28th December.

Fishermen Warning (Graphics Enclosed):

Fishermen are advised not to venture into

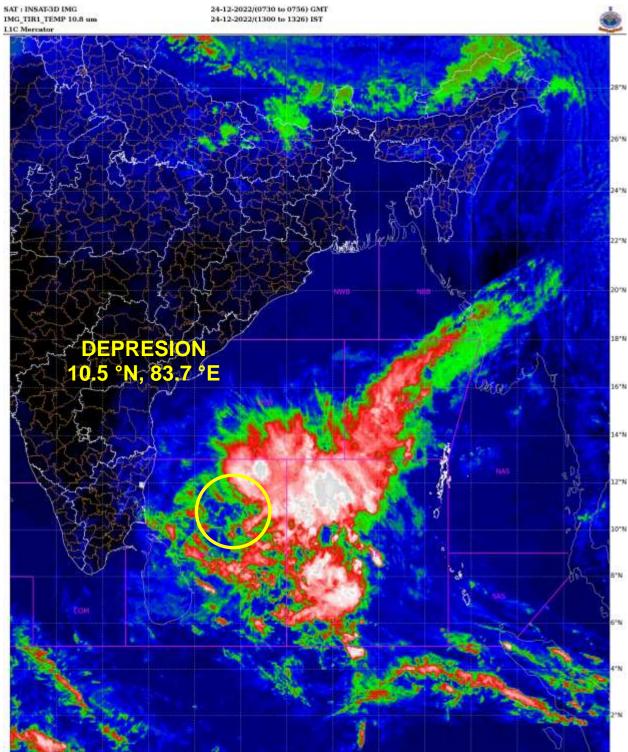
- Southwest Bay of Bengal and along & off Sri Lanka coast on 24th & 25th December.
- Adjoining areas of southeast & westcentral Bay of Bengal on 24th December.
- Gulf of Mannar, Comorin Area and along & off south Tamil Nadu and west Sri Lanka coasts during 24th-26th December.
- Sea areas of Lakshadweep Islands & adjoining Southeast Arabian Sea on 27th December.
- Sea areas of Southeast Arabian Sea & adjoining Lakshadweep Islands on 28th December.

The System is continuously being monitored and next bulletin will be issued at 2030 hours IST of today, the 24th December, 2022.

(M. Sharma)
Scientist D, Cyclone Warning Division, New Delhi

Copy to:ACWC Mumbai & Chennai//CWC Ahmedabad/ CWC Thiruvananthapuram/MC Goa

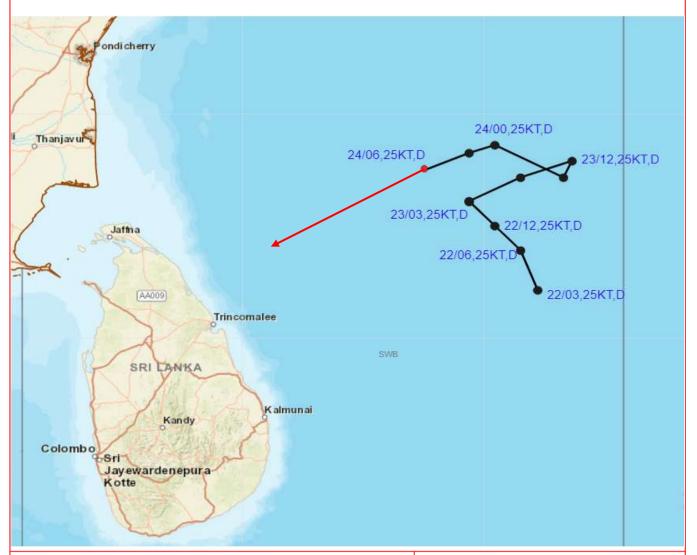
LEGEND: Heavy Rainfall: 64.5 to 115.5mm, Very Heavy Rainfall: 115.6 to 204.4mm Most Places: more than 76% of total stations, Isolated Places: Less than 25% of total



IMD, DELHI



OBSERVED AND FORECAST TRACK OF DEPRESSION OVER SOUTHWEST BAY OF BENGAL BASED ON 0600 UTC OF 24th DECEMBER, 2022



DATE/TIME IN UTC IST=UTC + 0530

L: LOW PRESSURE AREA

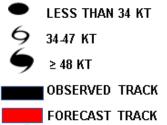
WML: WELL MARKED LOW PRESSURE AREA

D: DEPRESSION (17-27 KT)

DD: DEEP DEPRESSION (28-33 KT) CS: CYCLONIC STORM (34.47 KT)
SCS: SEVERE CYCLONIC STORM (48.63KT)
VSCS: VERY SEVERE CYCLONIC STORM (64.89 KT)

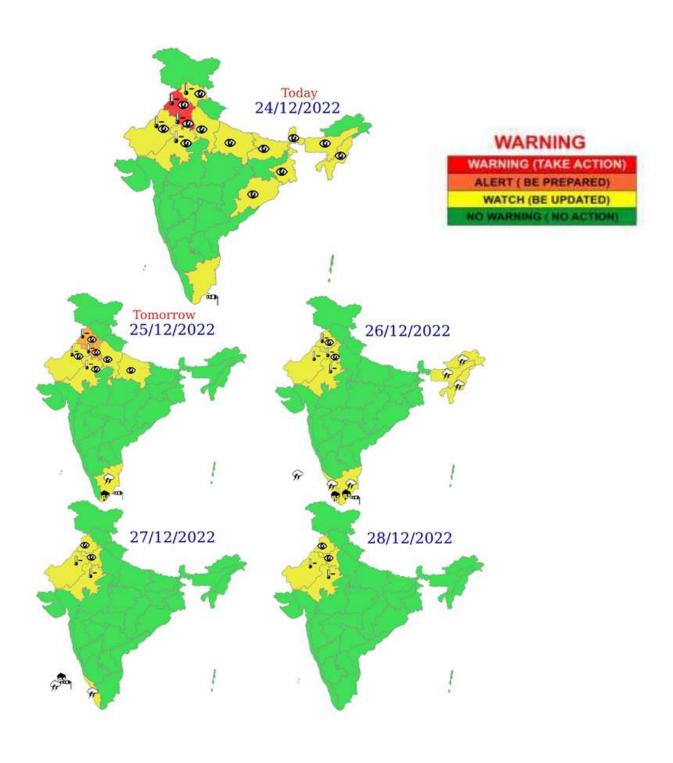
ESCS: EXTREMELY SEVERE CYCLONIC STORM (90-119 KT)

Sucs: SUPER CYCLONIC STORM (≥20 KT)



CONE OF UNCERTAINTY

WEATHER WARNING GRAPHICS





Heavy Rain



Strong Winds





Heavy Snow



Wisibility



Cold Wave



Thunderstorm



Cyclone



+ Heat Wave



Dust Storm



Squall/ Hail



Sea State

